Centre Number	Candidate Number	Candidate Name

CAMBRIDGE INTERNATIONAL EXAMINATIONS International General Certificate of Secondary Education

GEOGRAPHY 0460/05

Paper 5 Alternative to Coursework

May/June 2003

1 hour 45 minutes

INSERT

READ THESE INSTRUCTIONS FIRST

This insert contains all the Figures and Table referred to in the Questions.

Write your name, Centre number and candidate number in the spaces at the top of this page and attach the insert to your answer paper/answer booklet.

This document consists of 3 printed pages and 1 blank page.

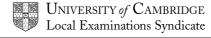


Table 1 for Question 1

	Location	Footpath width (m)	% bare ground					
	Location		West			East		
North East Path	600 m	0.2	0	20	0	0		
	400 m	0.6	0	32	26	0		
	200 m	0.8	0	41	38	0		
Information Centre		1.9	45	75	70	42		
South West Path	200 m	1.4	33	84	82	23		
	400 m	1.3	18	98	95	10		
	600 m	0.3	0	9	30	2		

Table 2 for Question 1

Pedestrian Count						
am	pm	Total				
2	1	3				
12	7	19				
8	8	16				
40	45	85				
30	50	80				
40	55	95				
12	6	18				

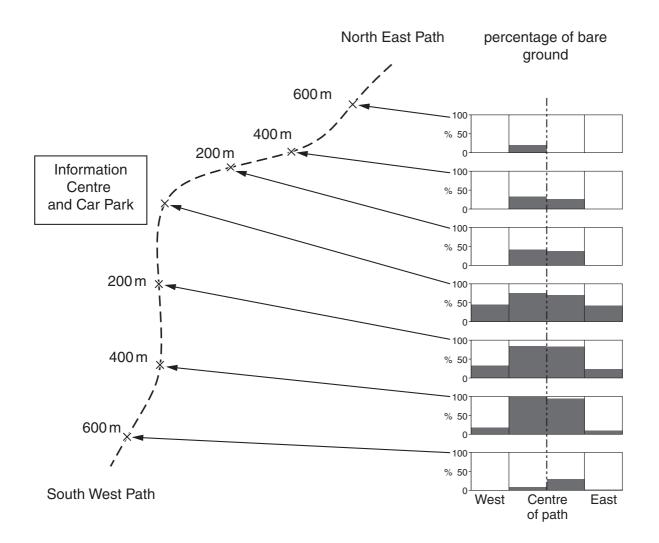


Fig. 1 for Question 1

Table 3 for Question 2

		Services at the settlements						Traffic Survey		
	Number of Buildings	Market	Church	Postal Agency	Health Clinic	School	Playground	Bank	Total Number of Services	Number of Vehicles
Settlement A	38	_	2	1	_	1	_	_	4	2
Settlement B	76	_	3	1	1	1	1	_	7	10
Settlement C	210	1	5	2	2	2	1	1	14	56

The relationship between the number of buildings and the number of services in a settlement

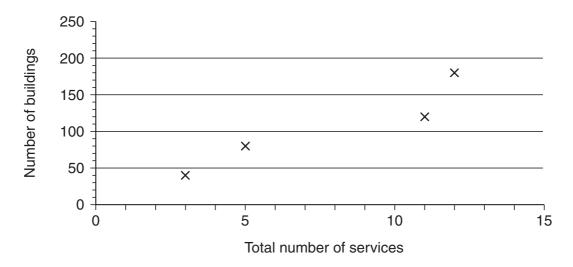


Fig. 2 for Question 2

BLANK PAGE